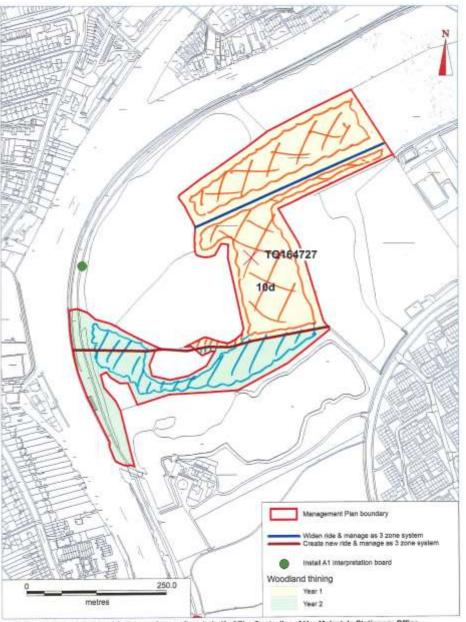
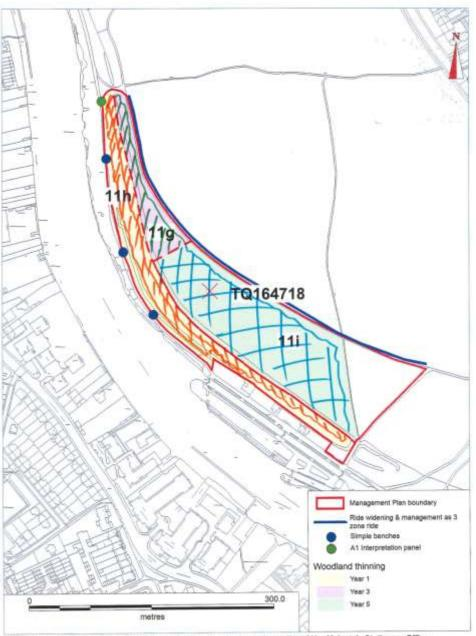
Woodland Management Plans Tasha Hunter LBRuT

Ham Lands North indicative map

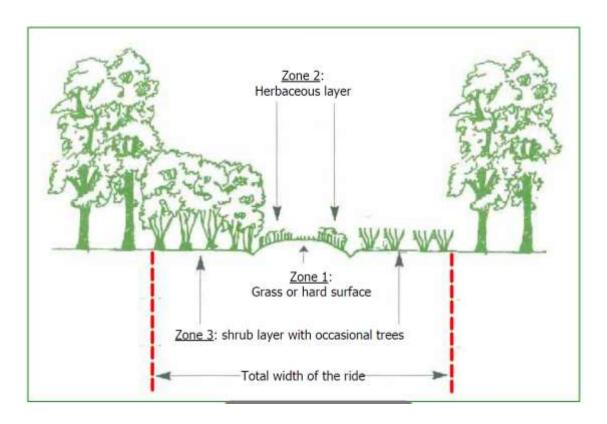


Reproduced by permission of Ordnance Survey ® on behalf of The Controller of Her Majesty's Stationery Office. © Crown copyright. All rights reserved. Licence number 100019441

Ham Lands South indicative map



Reproduced by permission of Ordnance Survey ® on behalf of The Controller of Her Majesty's Stationery Office. © Crown copyright, All rights reserved. Licence number 100019441



Taken from the Operations Note 11 managing woodland open space for wildlife



English Woodland Grant Scheme